7737-7703 **El Capitan Way**

Las Vegas, NV 89143

Lowe's Anchored Center

Multiple Ground Lease Pads/ Build to Suit available

Prime Hard Corner

Great Traffic Counts

Dense Residential Population

Direct freeway access to US-95

Caroline's Court

For Sale, Build to Suit or Ground Lease Call for offers - May, 2016



The areas represent the proposed area for sale or lease and is to be determined by a metes and bounds legal description by Nevada Licensed Surveyor

Population Summary 3 mile 5 mile 1 mile 2010 Total Population 21,764 75,579 143,417 23,972 87,575 162,686 2015 Total Population 26,189 99,678 180,898 2020 Total Population

Daily Traffic Counts

N. Durango - 33,000 cars per day El Capitan -16,825 cars per day

For More Information, Please Contact:

Christopher Beavor 702.730.2080 0 702.373.3175 C 702.947.6111 F

Bien Acdan


702.730.2080 0 702.701.2391 C 702.947.6111 F b@ssripm.com

CONFIDENTIAL INFORMATION MEMORANDUM

©2015 SSRI. The information contained in this document has been obtained from sources believed reliable. While SSRI does not doubt its accuracy, SSRI has not verified it and makes no guarantee, warranty or representation about it. It is your responsibility to independently confirm its accuracy and completeness. Any projections, opinions, assumptions or estimates used are for example only and do not represent the current or future performance of the property. The value of this transaction to you depends on tax and other factors which should be evaluated by your tax, financial and legal advisors. You and your advisors should conduct a careful, independent investigation of the property to determine to your satisfaction the suitability of the property for your needs. This is a confidential Memorandum intended solely for your limited use and benefit in determining whether you desire to express further interest in the acquisition of the Property. This Memorandum contains selected information pertaining to the Property and does not purport to be a representation of the state of affairs of the Property or the owner of the Property (the "Owner"), to be all-inclusive or to contain all or part of the information which prospective investors may require to evaluate a purchase of real property. All financial projections and information are provided for general reference purposes only and are based on assumptions relating to the general economy, market conditions, competition and other factors beyond the control of the Owner and S S R I Therefore, all projections, assumptions and other information provided and made herein are subject to material variation. All references to acreages, square footages, and other measurements are approximations. Additional information and an opportunity to inspect the Property will be made available to interested and qualified prospective purchasers. In this Memorandum, certain documents, including leases and other materials, are described in summary form. These summaries do not purport to be complete nor necessarily accurate descriptions of the full agreements referenced. Interested parties are expected to review all such

summaries and other documents of whatever nature independently and not rely on the contents of this Memorandum in any manner. Neither the Owner or SSRI, nor any of their respective directors, officers, Affiliates or representatives make any representation or warranty, expressed or implied, as to the accuracy or completeness of this Memorandum or any of its contents, and no legal commitment or obligation shall arise by reason of your receipt of this Memorandum or use of its contents; and you are to rely solely on your investigations and inspections of the Property in evaluating a possible purchase of the real property..The Owner expressly reserved the right, at its sole discretion, to reject any or all expressions of interest or offers to purchase the Property, and/or to terminate discussions with any entity at any time with or without notice which may arise as a result of review of this Memorandum. The Owner shall have no legal commitment or obligation to any entity reviewing this Memorandum or making an offer to purchase the Property unless and until written agreement(s) for the purchase of the Property have been fully executed, delivered and approved by the Owner and any conditions to the Owner's obligations therein have been satisfied or waived. By receipt of this Memorandum, you agree that this Memorandum and its contents are of a confidential nature, that you will hold and treat it in the strictest confidence and that you will not disclose this Memorandum or any of its contents to any other entity without the prior written authorization of the Owner or SSRI You also agree that you will not use this Memorandum or any of its contents in any manner detrimental to the interest of the Owner or SSRI after reviewing this Memorandum, you have no further interest in purchasing the Property, kindly return this Memorandum to SSRI SSRI and the SSRI logo are service marks of SSRI and/or its affiliated or related companies in the United States and other countries. All other marks displayed on this document are the property of their respective owners.

Caroline's Court - Site Aerial



Caroline's Court Property Overview

Multiple Pad - Build to Suit or Ground Lease

Parcel 5 - Pad A

Build to Suit or Ground Lease Size +/- 1.14 acres Potential Bank / Restaurant

Parcel 5 - Pad B

Build to Suit or Ground Lease Size +/- .69 acres Potential Fast Food

Parcel 5 - Pad C

For Sale, Build to Suit or Ground Lease Size +/- 1.03 acres Potential C Store / Big Box retail

Parcel 5 - Pad D

Build to Suit or Ground Lease Size +/- .92 acres Potential Restaurant / Retail

Parcel 6 - Pad D: Existing Inline Building

For Sale
Size +/- 1.14 acres
Multiple 10 Units 100% Leased
List Price - \$4.8M
6.75% - Cap Rate

Parcel 6 - Pad E:

Build to Suit or Ground Lease Size +/- 2.31 acres Potential Big Box / Retail Grocery / Multiple use

Parcel 6 - Pad F

Build to Suit or Ground Lease Size +/- .34 acres Potential Auto Service



7737 **El Capitan Way** Parcel 2

Las Vegas, NV 89143

Lowe's Anchored Center

High Freeway Visibility

+/- 4.81 acres

For Sale or Ground Lease

Potential Self Storage or **Medical Office**

List Price: \$1.8M

Caroline's Court For Sale or Ground Lease



The areas represent the proposed area for sale or lease and is to be determined by a metes and bounds legal description by Nevada Licensed Surveyor

3 mile **Population Summary** 1 mile 5 mile 2010 Total Population 21,764 75,579 143,417 23,972 87,575 162,686 2015 Total Population 26,189 99,678 180,898 2020 Total Population

Daily Traffic Counts

N. Durango - 33,000 cars per day El Capitan -16,825 cars per day

For More Information, Please Contact:

Christopher Beavor 702.730.2080 0 702.373.3175 C 702.947.6111 F

Bien Acdan 702.730.2080 0

702.701.2391 C 702.947.6111 F b@ssripm.com

7737 **El Capitan Way** Parcel 5

Las Vegas, NV 89143

Lowe's Anchored Center For Sale or Ground Lease

Parcel 5 - Pad A **Build to Suit or Ground Lease** Size +/- 1.14 acres Potential Bank / Restaurant

Parcel 5 - Pad B **Build to Suit or Ground Lease** Size +/- .69 acres Potential Fast Food

Parcel 5 - Pad C For Sale, Build to Suit or Ground Lease Size +/- 1.03 acres Potential C Store / Big Box retail

Parcel 5 - Pad D **Build to Suit or Ground Lease** Size +/- .92 acres Potential Restaurant / Retail

Caroline's Court For Sale, Build to Suit or Ground Lease



The areas represent the proposed area for sale or lease and is to be determined by a metes and bounds legal description by Nevada Licensed Surveyor

Population Summary 3 mile 1 mile 5 mile 2010 Total Population 21,764 75,579 143,417 23,972 87,575 162,686 2015 Total Population 26,189 99,678 180,898 2020 Total Population

Daily Traffic Counts

N. Durango - 33,000 cars per day El Capitan -16,825 cars per day

For More Information, Please Contact:

Christopher Beavor 702.730.2080 0 702.373.3175 C 702.947.6111 F

Bien Acdan

702.730.2080 0 702.701.2391 C 702.947.6111 F b@ssripm.com

7703 **El Capitan Way** Parcel 6

Las Vegas, NV 89143

Lowe's Anchored Center For Sale or Ground Lease

Parcel 6 - Pad D: For Sale Size +/- 1.14 acres Multiple 10 Units 100% Leased List Price - \$4.8M

6.75% - Cap Rate

Parcel 6 - Pad E: **Build to Suit or Ground Lease** Size +/- 2.31 acres Potential Big Box / Retail Grocery / Multiple use

Parcel 6 - Pad F **Build to Suit or Ground Lease** Size +/- .34 acres Potential Auto Service

Caroline's Court For Sale, Build to Suit or Ground Lease



The areas represent the proposed area for sale or lease and is to be determined by a metes and bounds legal description by Nevada Licensed Surveyor

Population Summary 3 mile 1 mile 5 mile 2010 Total Population 21,764 75,579 143,417 23,972 87,575 162,686 2015 Total Population 26,189 99,678 180.898 2020 Total Population

Daily Traffic Counts

N. Durango - 33,000 cars per day El Capitan -16,825 cars per day

For More Information, Please Contact:

Christopher Beavor 702.730.2080 0 702.373.3175 C 702.947.6111 F

Bien Acdan

702.701.2391 C 702.947.6111 F b@ssripm.com

About the Area

The property is located in the direct path of growth in the Las Vegas Valley, at the on/off ramp of US Highway 95 and N. Durango Drive (76,800 vehicles per day at intersection). The site benefits from excellent street visibility along N. Durango Drive and N. El Capitan Way, and features a large monument sign visible from the Highway. The property is also located adjacent to an Albertson's, Fresh & Easy, and Walgreens creating excellent tenant synergy and strong cross over shopping. In addition there are over 150,000 people living within a 5 mile radius with an average household income above \$96,000.

NORTH WEST LAS VEGAS COMMUNITIES

North West Las Vegas Communities are known for their quality and great locations. From Cheyenne, just north of Summerlin, to the north and from the I-95 to the west is generally considered north west Las Vegas. Many claim that it has the Summerlin feel without the Summerlin prices. Communities like Iron Mountain Ranch or El Capitan Ranch offer very comfortable living. In fact, residents enjoy just about every style and price range of housing found in the valley. Las Vegas real estate from starter homes to elaborate custom homes people can find what they want. The north west is one area where a lot of custom building is still happening. Huge homes spread over considerable acreage have been around for years as neighboring homes are being built. Many homes in Las Vegas look alike in style and feel but certain parts of the north west display new unique homes. Some of the communities are designed in conformity for those who enjoy the traditional neighborhood feel. Some of the newest communities developed in the valley can be found as ground is broken daily.

Many people decide to live in north west Las Vegas because of its distance from the hustle and bustle of city life. They have adequate access if they want it but in many cases residents are 40 minutes from the strip which narrows down the noise, traffic, and activity. It is out of the way for those who prefer a quieter standard of living.

Many of the streets and neighborhoods have been around for a decade so shopping centers and business parks are already established which isn't the case in some still developing parts of town. Huge grocery centers, pet stores, furniture, banks, restaurants, etc. are close at hand. Well kept parks are frequently found throughout the north western real estate developments. Some are specific to a community and some are available to the general public. Swimming pools, basketball, sand volleyball, barbeques, and many more features are available. Though the north west is out of the way there is great access to the rest of the city. The Beltway 215 has been expanded to handle a great deal of traffic. The I-95 cuts strait toward the strip when going south and towards Mt. Charleston when going north. Both intersect with the I-15. Arterial streets run through the area as well providing for ample access to most areas of town.

Source: Las Vegas Community Guide



Market Overview

NORTH WEST LAS VEGAS COMMUNITIES

North West Las Vegas Communities are known for their quality and great locations. From Cheyenne, just north of Summerlin, to the north and from the I-95 to the west is generally considered north west Las Vegas. Many claim that it has the Summerlin feel without the Summerlin prices.

Communities like Iron Mountain Ranch or El Capitan Ranch offer very comfortable living. In fact, residents enjoy just about every style and price range of housing found in the valley. Las Vegas real estate from starter homes to elaborate custom homes people can find what they want. The north west is one area where a lot of custom building is still happening. Huge homes spread over considerable acreage have been around for years as neighboring homes are being built. Many homes in Las Vegas look alike in style and feel but certain parts of the north west display new unique homes. Some of the communities are designed in conformity for those who enjoy the traditional neighborhood feel. Some of the newest communities developed in the valley can be found as ground is broken daily.

Many people decide to live in north west Las Vegas because of its distance from the hustle and bustle of city life. They have adequate access if they want it but in many cases residents are 40 minutes from the strip which narrows down the noise, traffic, and activity. It is out of the way for those who prefer a quieter standard of living.

North west Las Vegas communities tend to have fewer or lower HOAs than some other parts of the valley. Some of the communities were built with the idea in mind that the residents and home owners would govern themselves and maintain great neighborhoods. For those who don't mind paying for an HOA to ensure their community remains clean and orderly there are communities for them.

Many of the streets and neighborhoods have been around for a decade so shopping centers and business parks are already established which isn't the case in some still developing parts of town. Huge grocery centers, pet stores, furniture, banks, restaurants, etc. are close at hand.

Well kept parks are frequently found throughout the north western real estate developments. Some are specific to a community and some are available to the general public. Swimming pools, basketball, sand volleyball, barbques, and many more features are available.

Though the north west is out of the way there is great access to the rest of the city. The Beltway 215 has been expanded to handle a great deal of traffic. The I-95 cuts strait toward the strip when going south and towards Mt. Charleston when going north. Both intersect with the I-15. Arterial streets run through the area as well providing for ample access to most areas of town.





Market Overview - Skye Canyon Master Planned Development



1700 Acre master Planned Community

9000 New Homes Scheduled

Models open Summer 2015

Hiking & Biking Trails

Outdoor Living

Swim Center & Splash Park, Sports Fields

Skye Canyon Homes for Sale

The brand new model homes of Skye Canyon will be released in the summer of 2015! Nestled in the far northwest corner of the Las Vegas Valley and beautifully situated between Mount Charleston and Floyd Lamb State Park, the Skye Canyon development will be a 1700 acre master planned community emphasizing outdoor recreation and the scenic beauty of the surrounding countryside. The official groundbreaking took place in early June of 2014. Once completed, the Sky Canyon community will feature 9,000 homes in separate neighborhoods that will range from modest single family residences to luxury estates, and be priced from the \$200s to the \$600s. The master plan's lifestyle will emphasize outdoor living, and each unique neighborhood will have its own private park. Since Skye Canyon is so close to the Mount Charleston area, the landscaping will incorporate lots of tall pine trees. The community center features will include hiking & biking trails (including a bike repair shop), a swim center with splash park, sports fields, a community garden and local farmer's market, coffee and wine bar, and yoga and exercise pavillions.

According to Olympia Companies, the developers of Skye Canyon, the community will offer "an active, outdoor lifestyle, robust community engagement and multi-generational living that will redefine and elevate community life in greater Las Vegas.

Skye Canyon is located in the 89166 zip code and 89143 zip code. (See the Las Vegas zip code map.) View more Las Vegas Homes for sale.



City of Las Vegas and Clark County Government Summary

	Las Vegas	Clark County ⁽¹⁾
Population (2013)	606,762	2,062,253
Existing Land Use (sq. miles)	135.8	7891.4
Population Density (per sq. mile)	4,468	261
Government Structure	Council/Manager	County Commission/Manager (2)
Planning Commission	Yes	Yes and City Council (3)
Industrial Plan Approval	Yes	Yes (4)
Zoning Regulations	Yes	Yes
Industrial Bond Financing Limit	\$8,500,000	\$8,500,000 - \$20,000,000 (5)
Local Adopted Budget (6) (Total Expenditures):		
FY 2011-12	\$1,370,802,900	\$8,446,574,900
FY 2012-13	\$1,199,946,100	\$8,327,102,234
FY 2013-14	\$1,141,723,233	\$8,166,689,413
Combined Tax Rate (Operating):	2.7139	Varies based on local tax district
Full-time Equivalent Employees	3.2802	Varies based on local tax district
Total Property Tax Rate (7)	3,121	18,168
FY 2011-12	\$3.2782	\$2.5017 - \$3.4030
FY 2012-13	\$3.2782	\$2.5017 - \$3.4030
FY 2013-14	\$3.2782	\$2.5017 - \$3.4030

⁽¹⁾ Clark County is comprised of five incorporated cities (Boulder City, Henderson, Las Vegas, Mesquite and North Las Vegas) and Unincorporated Clark County (31 areas/townships).

Sources: Individual entities. (November 2013).



⁽²⁾ Unincorporated Clark County is governed by a commission and Clark County's five cities have a council/manager structure.

⁽³⁾ Planning in the city of Mesquite is conducted through a city council and the rest of the governmental jurisdictions in Clark County have a planning commission.

⁽⁴⁾ City council and staff for the city of Mesquite.

⁽⁵⁾ Bond limit is \$20,000,000 for the city of Henderson and \$10,000,000 for the rest of Clark County's jurisdictions.

⁽⁶⁾ Based on the county and locality adopted budget reports for each jurisdiction. Does not account for all service budgets in Clark County (e.g., airport, convention and visitors, fire/emergency, redevelopment, transportation, etc.).

⁽⁷⁾ Per every \$100 of assessed value. Entities that provide services for individual tax districts that comprise the Total Property Tax Rate are grouped into various tax rates: Combined Tax Rate, County Tax Rate, Combined Special District Tax Rate, School Tax Rate and State Tax. Clark County rates vary by tax district.

Las Vegas Population Change and Household Income by Zip Code

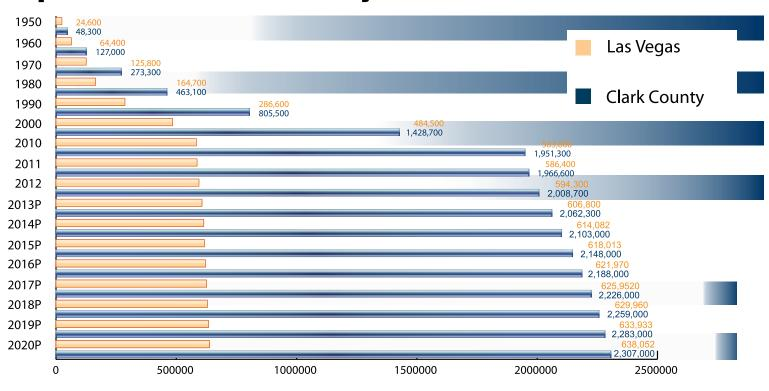
Zip Code	Population 2012	Population 2013	% Change	Median Household Income
89101	40,516	41,111	1.5%	\$21,712
89102*	35,054	35,550	1.4%	\$29,120
89104*	34,724	35,294	1.6%	\$29,985
89106	25,849	26,312	1.8%	\$27,330
89107	38,323	38,894	1.5%	\$40,726
89108	74,723	76,014	1.7%	\$38,960
89110*	74,636	75,755	1.5%	\$39,901
89117*	54,272	55,116	1.6%	\$47,543
89124*	6,996	7,111	1.6%	\$67,969
89128	36,616	37,161	1.5%	\$46,051
89129*	52,253	53,543	2.5%	\$58,881
89130	31,517	32,274	2.4%	\$58,021
89131*	44,588	45,682	2.5%	\$72,823
89134	24,463	24,818	1.5%	\$52,207
89138	12,630	13,006	3.0%	\$78,427
89143	13,565	13,959	2.9%	\$69,865
89144	18,462	18,713	1.4%	\$68,027
89145	25,773	26,183	1.6%	\$47,595
89146*	18,613	18,914	1.6%	\$38,974
89149*	33,521	34,595	3.2%	\$60,736
89166*	9,384	11,073	18.0%	\$64,052

^{*}Zip code includes other areas outside of Las Vegas boundaries.

Sources: Clark County Comprehensive Planning Department (2012-2013); Neilsen Claritas - 2014 estimates (September 2014).



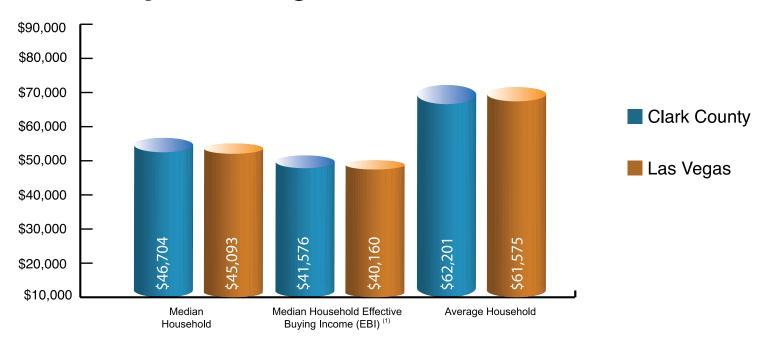
Population Estimates and Projections



Sources: Center for Business and Economic Research at UNLV; Nielsen Claritas - 2014; RCG Economics (September 2014).



Clark County and Las Vegas Residents' Income



⁽¹⁾ EBI: Personal income (wages, salaries, interest, dividends, rental income, and pension) after federal, state, and local taxes.

Source: Neilson Claritas - 2014 estimates (September 2014).



FOR MORE INFORMATION, PLEASE CONTACT:

Christopher Beavor

9325 W. Sahara Avenue Las Vegas, NV 89117 702.730.2080 0 702.947.6111 F chris@ssripm.com ssripm.com

Bien Acdan Executive Assistant

9325 W. Sahara Avenue Las Vegas, NV 89117 702.730.2080 0 702.947.6111 F b@ssripm.com ssripm.com

